



CLIENT

Aurora Construction Materials Pty Ltd

PROJECT

Address 5575 South Gippsland Road Lang Lang

Certificate of Title Volume 10257 Folio 300

SURVEY

Partial Title Re-establishment and Feature Survey

SCALE 1:4000		40	00	400	400	0.40
	0	40	80	120	160	240
Date of Survey		01/0	09/202	23		
Job Number		AA(0510			
Drawing Number		RFA	AC			
Drawing Issue Date		28/	09/23			
Drawn By		СН				
Original Page Size		A1				

NOTATIONS

This plan is part of the attached Professional Surveyors Report, which informs interpretation and fitness-for- purpose of

This plan and information shown must only be used by the client for its intended purpose. Lyssna Group does not warrant the use of the plan or information shown for any other purpose. All third parties are responsible for verifying information and its suitability for their purposes.

Title Re-establishment along South Gippsland Highway. Partial Title Re-Establishment survey.

Trees shown on this plan are overhanging the existing fence along the South Gippsland Highway. The extent of the branches are represented by the dripline and the canopy diameter is shown by 🛞

direction shown by $(10) \Rightarrow$ Please refer to Photo Plan AA501PHBC for photo location and

Please refer to Photo Plan AA501PHAC for photo location and

associated tree shown by identifier 506 © Lyssna Group 2023

Except as permitted under the Copyright Act 1968 (Cth) or granted in a

separate agreement, you may not reproduce or communicate any of the content of this plan or digital files, without permission of copyright owners. All other rights are reserved

LEGEND

103	TOE OF BANK	×	
201	TREE TRUNK		
201	DIAMETER OF CANOPY	Θ	
202	CANOPY DRIPLINE	×	
602	SHED	×	
613	BORE WELL	•	
712	ELECTRICITY POLE	②	
717	ELEC. OVERHEAD	×	— E —
903	FENCE	×	
723	TELCOM MARKER POST	Δ	
950	TITLE BOUNDARY		
993	EASEMENT	×	
VD(P)	VICMAP PROPERTY		

CERTIFICATION

I, ANDREW J. REAY of Suite 3 102 Dodds St Southbank, certify that this plan has been prepared from a survey made under my direction and supervision in accordance with the Surveying Act 2004 and completed on 01/09/23, that this plan is accurate and correctly represents the adopted boundaries and that the survey accuracy accords with that required by regulation 7(1) of the Surveying (Cadastral Surveys) Regulations 2015.

Date: 28/09/23

Licensed Surveyor Surveying Act 2004

SHEET 1 OF 4

Lyssna Group Pty Ltd 🔵

ABN 18 616 811 191 PO Box 1098, South Melbourne 3205 Suite 3, 102 Dodds Street Southbank VIC 3006 Australia






Tree	Dripline Overlapping or			
Identifier	Proposed Easement			
	(meters)			
514	1.6			
526	2.7			
527	1.7			
528	4.2			
529	1.0			
530	1.5			
532	4.3			
537	4.6			
550	2.3			
551	5.9			
552	4.8			
553	2.8			
554	1.7			
556	0.9			
557	2.9			
558	1.2			
560	5.7			
562	1.5			
563	2.7			
564	2.6			
565	2.9			
566	1.8			
567	0.6			
568	0.8			
569	2.6			
570	0.8			
571	0.8			
572	4.5			
574	2.6			

LEGEND	
DESCRIPTION	COLOUR
EASMENT TO BE REOMOVED	
PROPOSED BUND LOCATION	
PROPOSED NEW EASMENT ALLIGNMENT	

0.6


575



LOT 1 on TP23467H

TOE OF EMBANKMENT OF DAM

HIGHWAL



CLIENT

Aurora Construction Materials Pty Ltd

PROJECT

Address
5575 South Gippsland Road
Lang Lang
Certificate of Title

Volume 10257 Folio 300

SURVEY

ADVERTISED PLAN

Partial Title Re-establishment and Feature Survey

SCALE 1:1000	0	10	20	30	40	60
Date of Survey		01	/09/20:	23		
Job Number		AA	0510			
Drawing Number		RF	AC			
Drawing Issue Date	Э	28	/09/23			
Drawn By		CH	ł			
Original Page Size		A1				

NOTATIONS

This plan is part of the attached Professional Surveyors Report, which informs interpretation and fitness-for- purpose of this plan.

This plan and information shown must only be used by the client for its intended purpose. Lyssna Group does not warrant the use of the plan or information shown for any other purpose. All third parties are responsible for verifying information and its suitability for their purposes.

Title Re-establishment along South Gippsland Highway. Partial Title Re-Establishment survey.

Trees shown on this plan are overhanging the existing fence along the South Gippsland Highway. The extent of the branches are represented by the dripline and the canopy diameter is shown by

Please refer to Photo Plan AA501PHAC for photo location and direction shown by 10

Please refer to Photo Plan AA501PHBC for photo location and associated tree shown by identifier 506

© Lyssna Group 2023

Except as permitted under the Copyright Act 1968 (Cth) or granted in a separate agreement, you may not reproduce or communicate any of the content of this plan or digital files, without permission of copyright owners. All other rights are reserved

LEGEND

103	TOE OF BANK	×	
201	TREE TRUNK		
201	DIAMETER OF CANOPY	€3	
202	CANOPY DRIPLINE	×	
602	SHED	×	
613	BORE WELL	0	
712	ELECTRICITY POLE	②	
717	ELEC. OVERHEAD	×	— E —
903	FENCE	×	
723	TELCOM MARKER POST	Δ	
950	TITLE BOUNDARY		
993	EASEMENT	×	
VD(P)	VICMAP PROPERTY		
	TRACE		

SHEET 2 OF 4

Lyssna Group Pty Ltd

ABN 18 616 811 191

PO Box 1098, South Melbourne 3205

Suite 3, 102 Dodds Street

Southbank VIC 3006 Australia

LyssnaGroup.com

I veena Gi





CLIENT

Aurora Construction Materials Pty Ltd

PROJECT

Address 5575 South Gippsland Road **Lang Lang Certificate of Title**

SURVEY

Partial Title Re-establishment and Feature Survey

ı							
	SCALE 1:1000	0	10	20	30	40	60
	Date of Survey		01/	/09/202	23		
	Job Number		AA	0510			
	Drawing Number		RF	AC			
	Drawing Issue Date	Э	28	/09/23			
	Drawn By		CH	ł			
	Original Page Size		A1				

NOTATIONS

This plan is part of the attached Professional Surveyors Report, which informs interpretation and fitness-for- purpose of

This plan and information shown must only be used by the client for its intended purpose. Lyssna Group does not warrant the use of the plan or information shown for any other purpose. All third parties are responsible for verifying information and its suitability for their purposes.

Title Re-establishment along South Gippsland Highway. Partial Title Re-Establishment survey.

Trees shown on this plan are overhanging the existing fence along the South Gippsland Highway. The extent of the branches are represented by the dripline and the canopy diameter is shown by 🛞

Please refer to Photo Plan AA501PHAC for photo location and direction shown by (10)>

Please refer to Photo Plan AA501PHBC for photo location and associated tree shown by identifier © Lyssna Group 2023

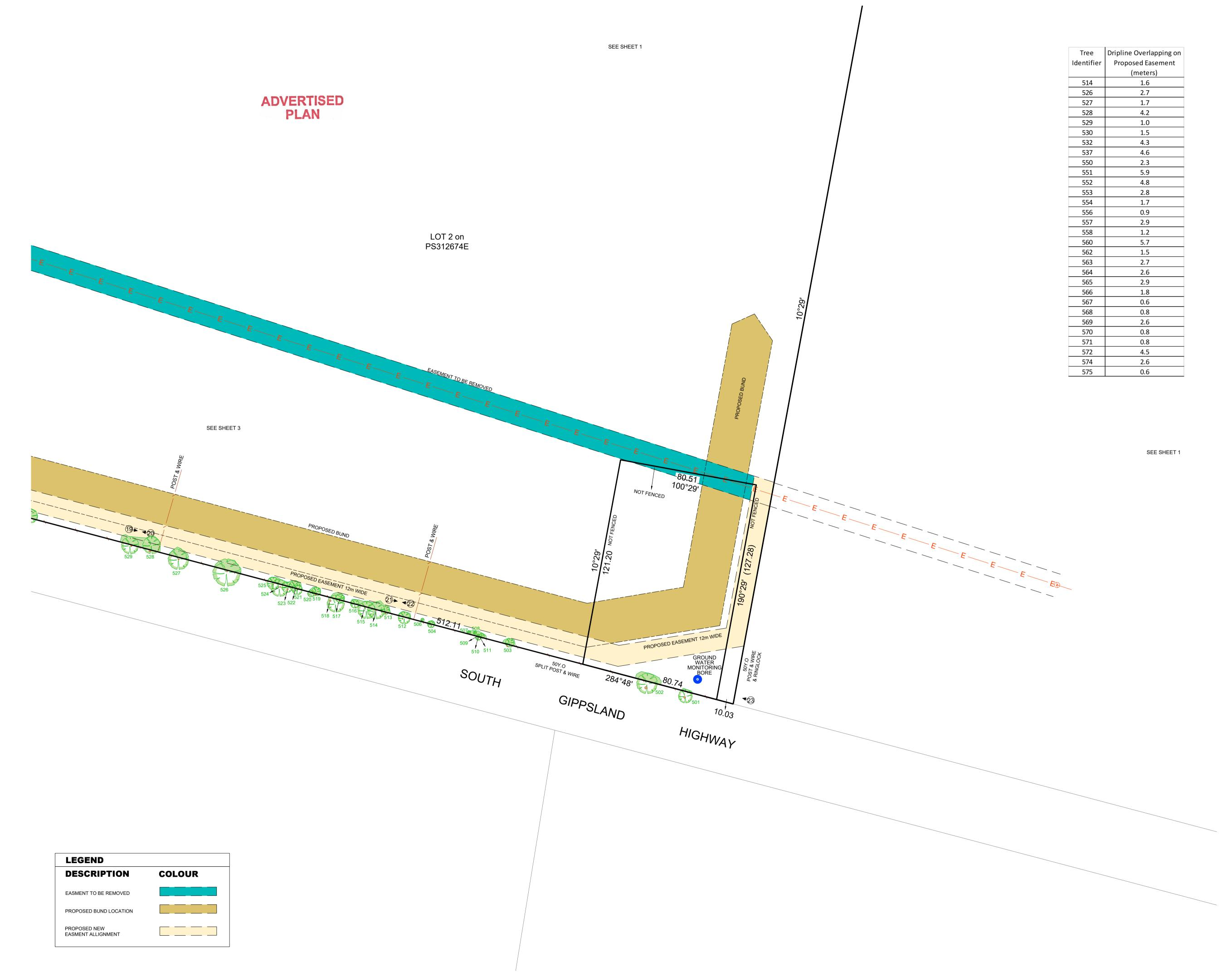
Except as permitted under the Copyright Act 1968 (Cth) or granted in a separate agreement, you may not reproduce or communicate any of the content of this plan or digital files, without permission of copyright owners. All

LEGEND

103	TOE OF BANK	×	
201	TREE TRUNK		
201	DIAMETER OF CANOPY	Θ	
202	CANOPY DRIPLINE	×	
602	SHED	×	
613	BORE WELL	•	
712	ELECTRICITY POLE	②	
717	ELEC. OVERHEAD	×	— E —
903	FENCE	×	
723	TELCOM MARKER POST	\triangle	
950	TITLE BOUNDARY		
993	EASEMENT	×	
VD(P)	VICMAP PROPERTY		
	TRACE		

SHEET 3 OF 4

Lyssna Group Pty Ltd ABN 18 616 811 191 PO Box 1098, South Melbourne 3205 Suite 3, 102 Dodds Street Southbank VIC 3006 Australia LyssnaGroup.com





CLIENT

Aurora Construction Materials Pty Ltd

PROJECT

Address
5575 South Gippsland Road
Lang Lang
Certificate of Title

Volume 10257 Folio 300

SURVEY

Partial Title Re-establishment and Feature Survey

SCALE 1:1000	0	10	20	30	40	60
Date of Survey		01	/09/20:	23		
Job Number	AA	.0510				
Drawing Number		RF	AC			
Drawing Issue Date	•	28	/09/23			
Drawn By		CH	ł			
Original Page Size		A1				

NOTATIONS

This plan is part of the attached Professional Surveyors Report, which informs interpretation and fitness-for- purpose of this plan.

This plan and information shown must only be used by the client for its intended purpose. Lyssna Group does not warrant the use of the plan or information shown for any other purpose. All third parties are responsible for verifying information and its suitability for their purposes.

Title Re-establishment along South Gippsland Highway. Partial Title Re-Establishment survey.

Trees shown on this plan are overhanging the existing fence along the South Gippsland Highway. The extent of the branches are represented by the dripline and the canopy diameter is shown by

Please refer to Photo Plan AA501PHAC for photo location and direction shown by 10>

Please refer to Photo Plan AA501PHBC for photo location and associated tree shown by identifier
© Lyssna Group 2023

Except as permitted under the Copyright Act 1968 (Cth) or granted in a separate agreement, you may not reproduce or communicate any of the content of this plan or digital files, without permission of copyright owners. All other rights are reserved

LEGEND

103	TOE OF BANK	×	
201	TREE TRUNK		
201	DIAMETER OF CANOPY	Θ	
202	CANOPY DRIPLINE	×	
602	SHED	×	
613	BORE WELL	•	
712	ELECTRICITY POLE	②	
717	ELEC. OVERHEAD	×	— E —
903	FENCE	×	
723	TELCOM MARKER POST	A	
950	TITLE BOUNDARY		
993	EASEMENT	×	
VD(P)	VICMAP PROPERTY		
	TRACE		

SHEET 4 OF 4

Lyssna Group Pty Ltd

ABN 18 616 811 191

PO Box 1098, South Melbourne 3205

Suite 3, 102 Dodds Street

Southbank VIC 3006 Australia

LyssnaGroup.com