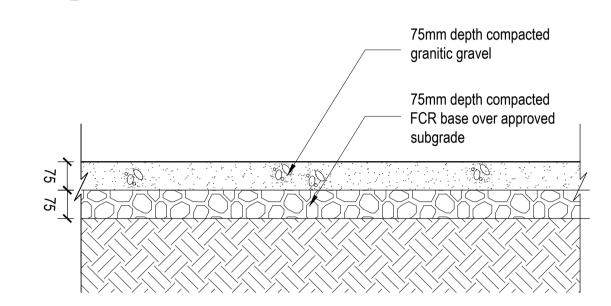
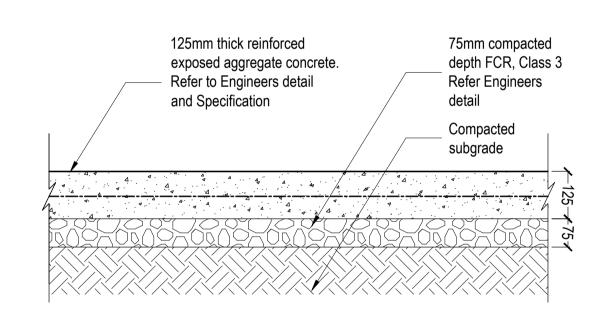


O1 TYPICAL BLUESTONE PAVING DETAIL
LDD03 1:10 @ A1 | 1:20 @ A3

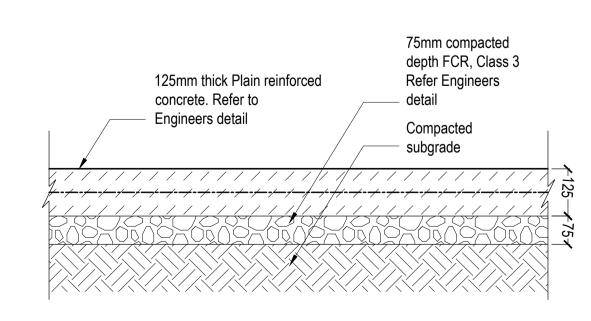


1:10 @ A1 | 1:20 @ A3

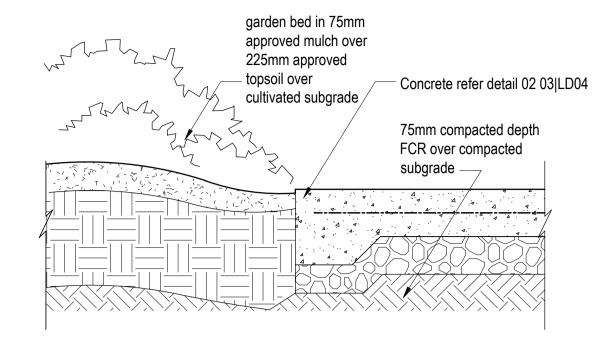


TYPICAL EXPOSED AGGREGATE CONCRETE DETAIL

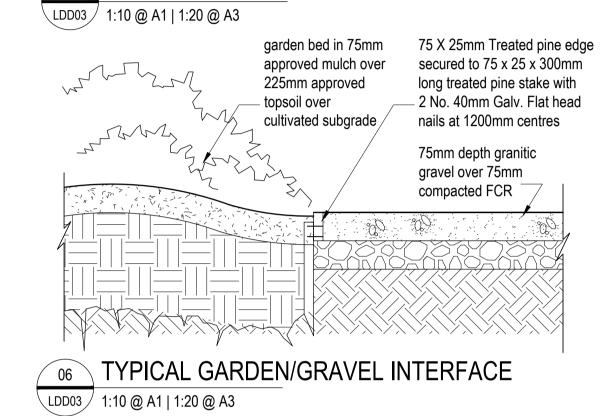
1:10 @ A1 | 1:20 @ A3

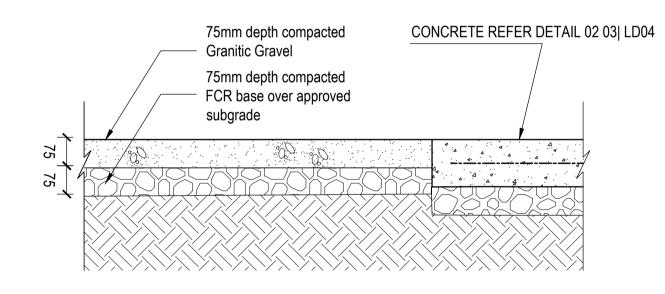


O4 TYPICAL PLAIN CONCRETE DETAIL
1:10 @ A1 | 1:20 @ A3

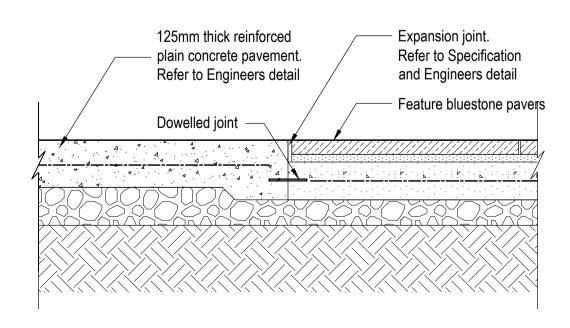


TYPICAL GARDEN/CONCRETE INTERFACE

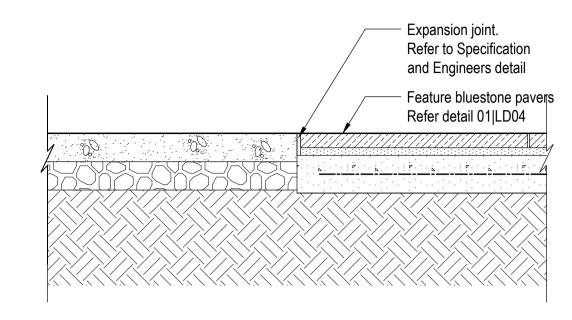




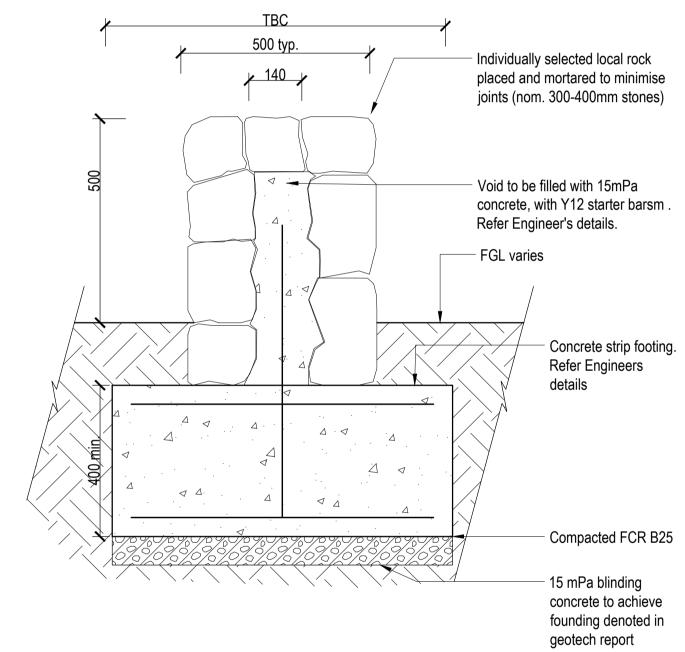
07 TYPICAL GRAVEL/CONCRETE INTERFACCE
LDD03 1:10 @ A1 | 1:20 @ A3



08 TYPICAL CONCRETE/BLUESTONE PAVER INTERFACE
1:10 @ A1 | 1:20 @ A3



08 TYPICAL GRAVEL/BLUESTONE PAVER INTERFACE
LDD03 1:10 @ A1 | 1:20 @ A3



09 STONE WALL DETAIL
1:10 @ A1 | 1:20 @ A3



EMMANUEL COLLEGE
YEAR 9 CENTRE

3/45 Railway Road Blackburn

info@fraserdesign.com.au

www.fraserdesign.com.au

0417 307 497

PO Box 8147 Croydon Victoria 3136

DRAWING: DETAILS

DRG.NO. LDD03

THE CONTRACTOR MUST VERIFY ALL DIMENSIONS ON SITE PRIOR TO COMMENCING ANY WORK OR MAKING ANY SHOP DRAWINGS. FIGURED DIMENSIONS SHOULD BE USED IN PREFERENCE TO SCALED DIMENSIONS ANY NOT BE REPRODUCED OR DISTRIBUTED WITHOUT PRIOR PERMISSION FROM THE LANDSCAPE ARCHITECT. THIS DRAWING REMAINS COPYRIGHT AND THE PROPERTY OF THE LANDSCAPE ARCHITECT.

SCALE As noted

DRAWN BY MD CHKD LF

DATE 06.10.2022

REV. DD

ADVERTISED PLAN